



















- **A.** NEW CONNECTION TRAILS
- **B.** PAVILION & REST SHELTERS
- C. PLAYGROUND
- **D.** POND RESTORATION
- E. ENTRY SIGN
- **F.** DISC GOLF
- **G.** WILDFLOWER MASSES
- H. BRIDGE RESTORATION
- I. DRAINAGE IMPROVEMENTS
- **J.** PARKING
- **K.** STORAGE

PHASE II LEGEND

- L. CANOE LAUNCH ACCESS
- M. CANOE LAUNCH
- **N.** CANOE LAUNCH TRAILS
- O. RESTROOM RESTORATION
- **P.** BMX PUMP TRACK
- Q. ARCHERY





ADDITIONAL POTENTIAL USES:

- ARBORETUM and BIRDWATCHING
- FISHING AND SCOUTING GROUPS
- SMALL FESTIVALS
- FARMERS MARKET
- FOOD TRUCK RODEO
- GATHERINGS AND COMMUNITY EVENTS
- CONCERTS IN THE PARK
- YOGA

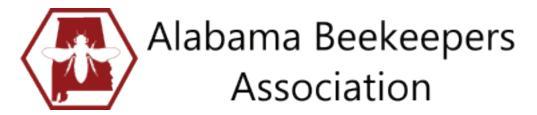
PROPOSED MASTER PLAN















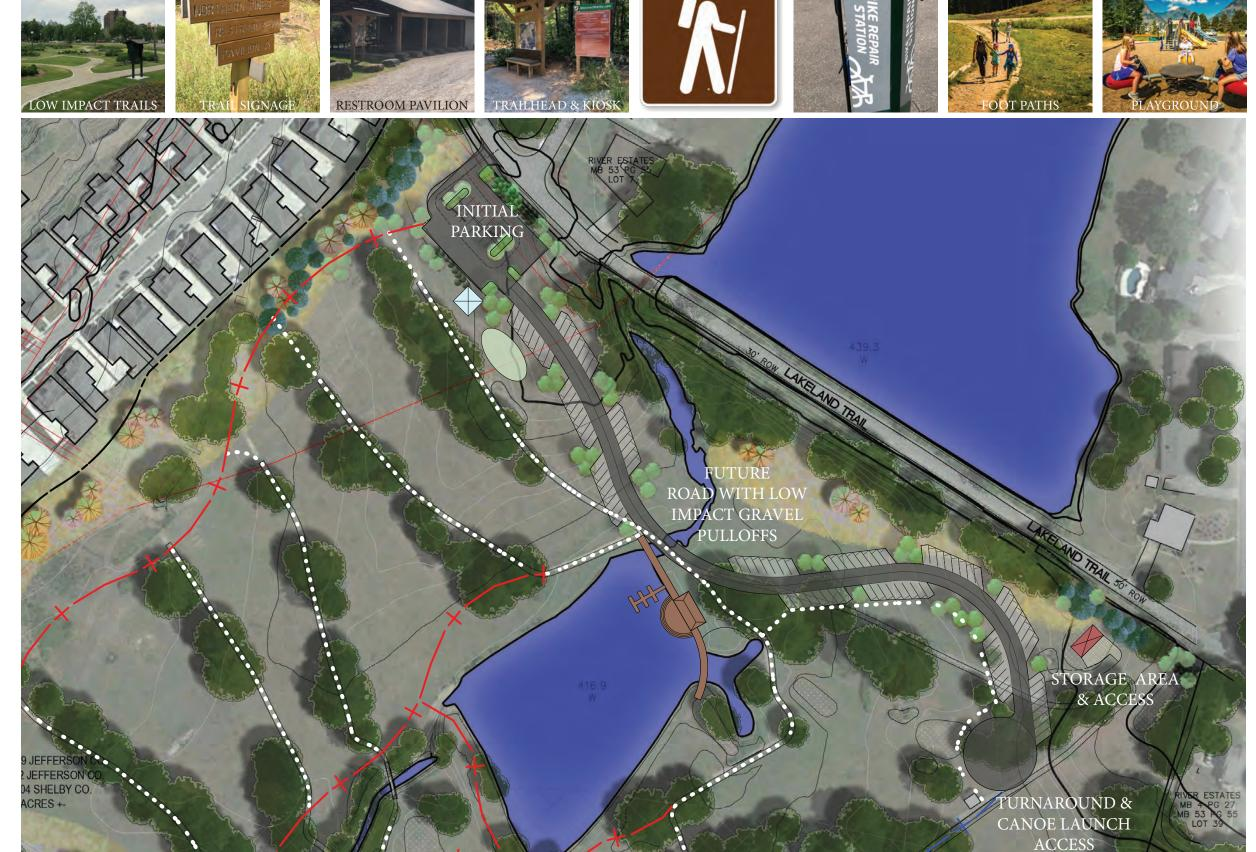




POTENTIAL PARTNERSHIPS:

- CITY OF VESTAVIA HILLS
- PARKS AND RECREATION
 BOARD
- VESTAVIA HILLS PARK AND RECREATION FOUNDATION
- ALTADENA NEIGHBORHOOD ORGANIZATIONS
- LOCAL SCOUT TROOPS
- ALABAMA BEEKEEPERS ASSOCIATION
- ALABAMA AUDUBON
- COMMUNITY FOUNDATION OF GREATER BIRMINGHAM
- LOCAL BUSINESSES
- BIRMINGHAM BEEKEEPERS
- BIRMINGHAM URBAN MOUNTAINBIKE PEDALERS (BUMP)

POTENTIAL PARTNERS & FUNDING





WAYFINDING AND SIGNAG



LOW IMPACT PARKING AND SITE CIRCULATION



NATURAL/SOFT MATERIAL SELECTION



RESIDENTIAL SCALE PARKING LOT (PLANTED, LOW DENSITY)

PROPOSED
PARKING & TRAILHEAD





WILDLIFE HABITAT RESTORATION



NATIVE WILDFLOWER/POLLINATOR MEADOWS



SHOWCASE NATIVE RIPIRAIN VEGETATION





REMOVE INVASIVES, CLEAN-UP, RESTORE AND STABILIZE BANKS


PROPOSED WILDFLOWER AREAS



















SIX FOOT WIDE PATHS OVER EXISTING CART PATH BASE



PLANNING FOR FLOODING EVENTS

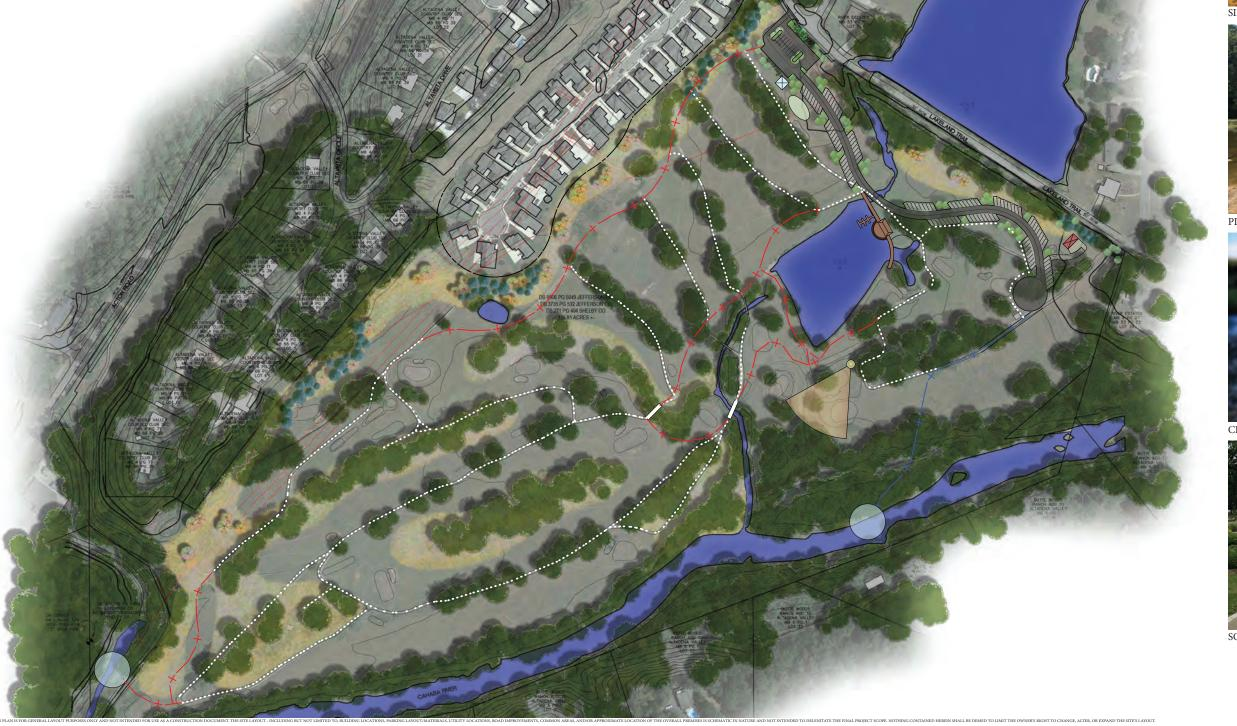


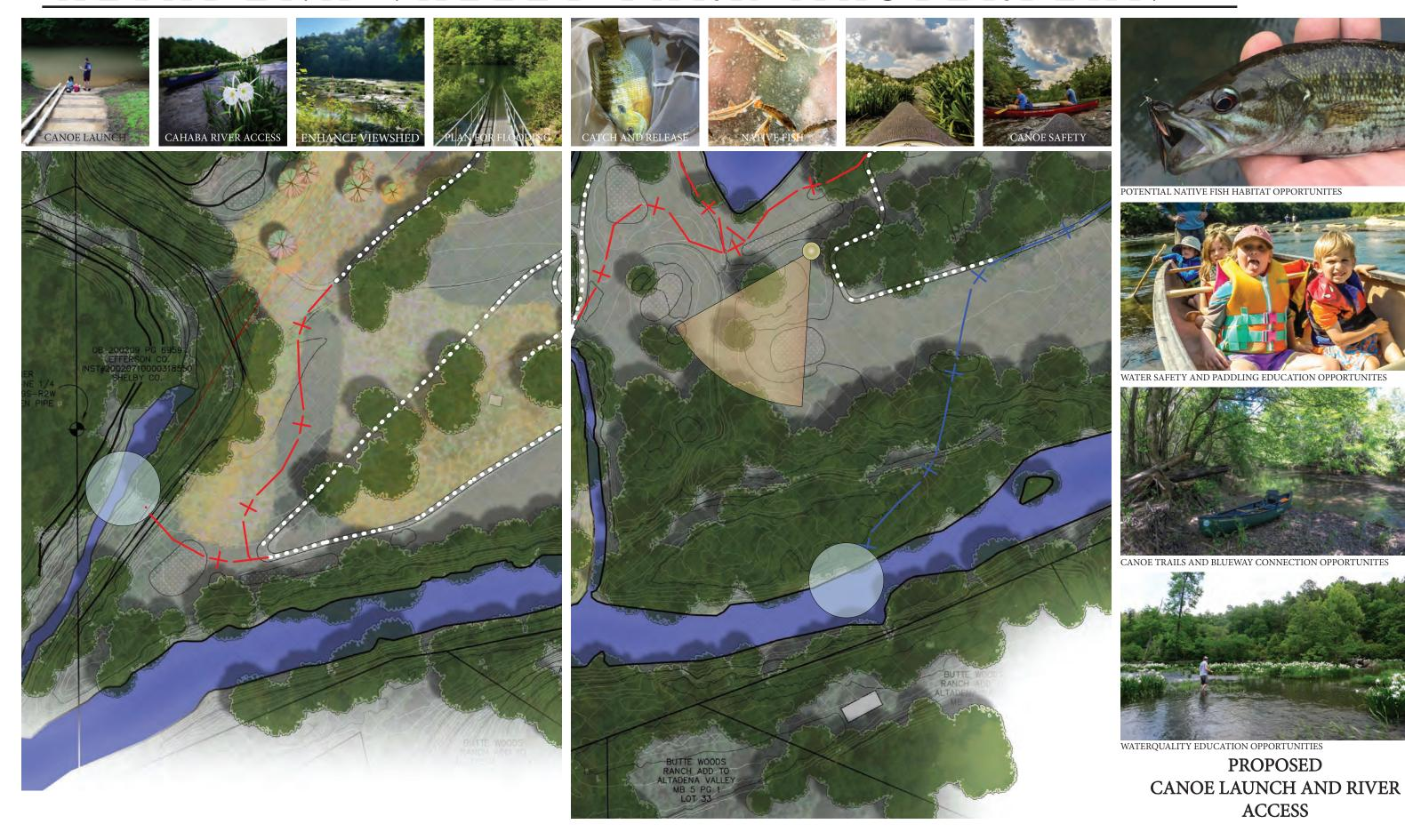
CREEK OVERBANK DETENTION OPPORTUNITIES

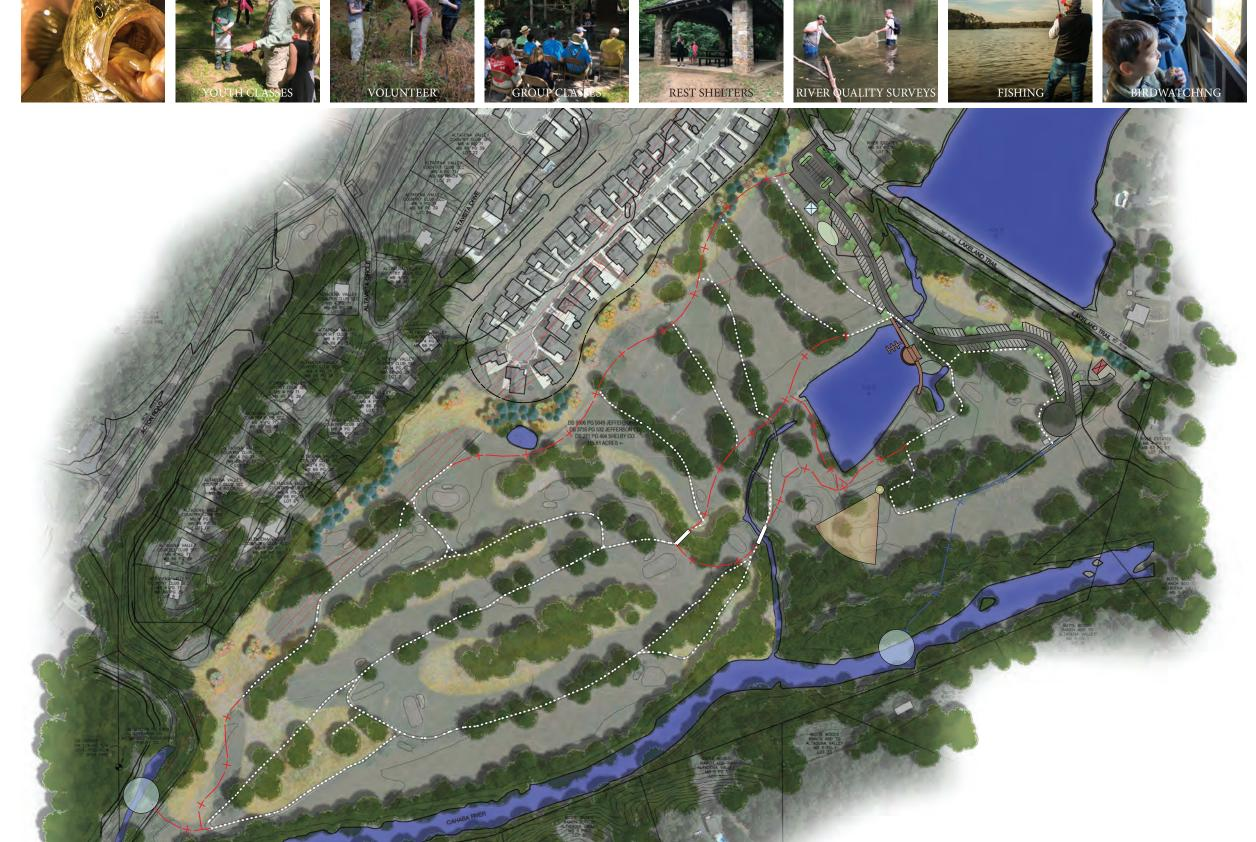


SOFT MATERIAL TRAILS WITH INTERPRETIVE SIGNAGE

PROPOSED
PATHS AND TRAILS









WATERSHED EDUCATION OPPORTUNITIE



NEIGHBORHOOD FESTIVALS AND PARK EVENTS



CONNECTION TO OTHER PARKS ALONG CAHABA



HABITAT RESTORATION AND SURVEY OPPORTUNITES

OTHER USES & ACTIVITES

